#### THE VILLAGE, LOXTON

Leave the 21st century behind and travel back to



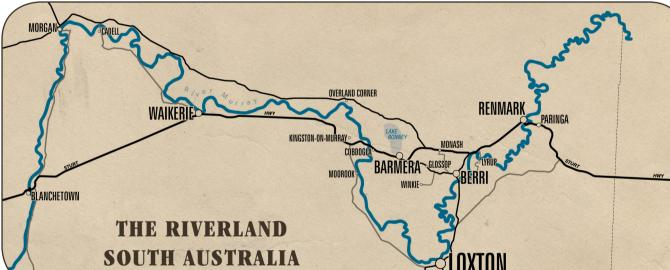
# **'THE PINES' HISTORIC HOUSE**

**AND GARDENS** 




Built in 1909, this historic





# HOMESTEAD AND MUSEUM **OLIVEWOOD HISTORIC**

rompleted in 1889. View horse drawn vlimet of Charles Chaffey and family is the native pine log cabin style four museum buildings, one of which orange orchards, olive groves and Olivewood Estate is comprised of by the Chaffey Bros. in 1887. Irrigation was pioneered at Renmark



vehicles and implements, large collection of photos and plant

by arrangement. associated with the fruit industry. Morning and afternoon tea

Ph: 8586 6175 | Email: olivewood.renmark@gmail.com .mq4-me01 \operation - Monday 10am-4pm.

## **BARINGA BRIDGE**

in facilitating local communications role nave played an important role lift-span bridge and associated both road and rail traffic, the historic the passage of river boats. Designed for pniwolls & 7201 yreunel ni beneqO




in the area in times of flooding.

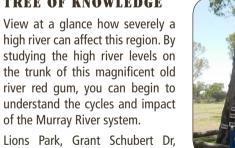








up.moo.notxoltisiv.www Loxton Visitor Information Centre



TREE OF KNOWLEDGE

of East Terrace, Loxton overlooks the river and town wharf. Loxton Visitor Information Centre | Ph: 8584 8071.

Captain Sturt and his heroic crew rowed their 27 foot whale boat past this point on January 30th 1830 during their Murray River exploration. This large memorial at the end



#### **STURT MEMORIAL AND LOOKOUT**

# **NOTXO1** sotie Inpiroteid S'bnalveviß edt vevoard

#### LOVEDAY **BARMERA**

- Lake Bonney
- sninß bna Napper's Bridge
- Memorial Barmera War
- Barmera Town Clock
- Loveday Internment
- duieD
- finament

# Walk

- RENMARK
- Argo Barge
- P.S. Industry
- & bestean & Olivewood Historic
- Renmark Paringa
- Community Museum

# BERRI

# History Walk of Berri

- **COBDOGLA**
- museuM noitepini
- unəsnM Waikerie Machinery

- Loxton's Pepper Tree House and Garden Loxton's Historic "zani9 adT" •

- The Bluebird
- Barmera Heritage
- Morgan Museum

### COBNER **OVERLAND**

Tree of Knowledge

& Lookout

• The Village

- Overland Corner Hotel
- **KINGSTON ON**
- muəsnM
- Paringa Bridge

- Waikerie Heritage Walk Cobdogla Steam &
- Waikerie Toy Museum

mussuM

**WAIKERIE** 

τοοκουτ

MURRAY

MORGAN

Kingston Bridge

Waikerie Pioneer

& War Museum Waikerie RSL

- 1956 Flood Exhibition
- East Terrace, Loxton
- Sturt Memorial

when the first pioneering families arrived in the region during the mid-1800s. See how farmers battled heat, drought and rabbit plagues and how dry Mallee plains



were transformed into lush citrus orchards. The everyday lives of the early settlers and their families are depicted in over 45 buildings and exhibits in The Village. See how they lived, where they shopped and banked, and the school their children attended.

Riverland's vibrant history!

come on, discover the

ουίνα ξίος νυοΓ γνοίειΗ

**BIVERLAND** 

Open Tuesday—Sunday 11am to 3pm (Closed Christmas Day and Good Friday). Allen Hosking Dr, Loxton. Ph: 8584 7194 | www.thevillageloxton.com.au

### **1956 MURRAY RIVER FLOOD EXHIBITION**

Located within The Village, Loxton. View the amazing collection of photographs from all over the Riverland showing the destruction and heart break left as the waters of the River Murray rose by a mammoth height in between May 1956 and January 1957. Loxton river levels rose by 7.42m.

The Village, Allen Hosking Drive, Loxton. Village entry fees apply.

sandstone villa and its contents were bequeathed to the people of Loxton for display and entertainment purposes by former owner,



Mrs Ella Kingdon. Sited on 2,000 square metres of beautiful gardens, the contents of the house represent a snapshot of the lifestyle of one of Loxton's pioneering families. 'The Pines' is proudly maintained by enthusiastic volunteers and is open every Sunday afternoon at 2pm for guided tours.

18 Henry Street Loxton. Ph: 8584 7785 | Email: info@thepinesloxton.com

### EAST TERRACE, LOXTON

The Rotunda in the centre of Loxton's vibrant shopping precinct, was built to remember the soldiers who lost their lives in World Wars I and II as well as Korea, Malaya, Borneo and Vietnam.



#### LOXTON'S PEPPER TREE

There are many stories regarding the famous Pepper Tree. Renown for its connection to William Charles Loxton who occupied a hut in close proximity to where the Pepper Tree stands.

Loxton.



Located on the exterior

boundary of The Village, Loxton. Allen Hosking Drive, Loxton.

#### **KINGSTON BRIDGE LOOKOUT**

One of Australia's greatest explorers, Captain Charles Sturt passed here on his Murray River expedition of 1830. The lookout that marks the spot offers good scenic views of the Murray River and backwaters.

Sturt Hwy, Kingston on Murray.



#### **MORGAN MUSEUM**

Take a walk around Morgan, a town rich in river history. Founded in 1878, Morgan was one of the busiest inland waterway ports. The Morgan



Museum comprises three separate buildings filled with items of memorabilia. Superb horse drawn and vintage vehicles are on display along with the old telephone exchange, a school room and farmhouse kitchen. Railway Terrace, Morgan.

Contact the Morgan Information and Resource Centre for more information. Fourth Street Morgan | Ph: 8540 2643

#### WAIKERIE RSL CLUB AND WAR MUSEUM

The museum is housed within the premises of the Waikerie RSL sub branch containing many items relating to local South Australians who fought in both World War I and II as well as the Vietnam War. Collections include uniforms, firearms, medals, photographs and other wartime memorabilia. There is also a library of books, videos and tapes available for loan and a bar for refreshments.

Open Mon, Wed, Thurs, Fri 2pm – 6pm and other times by arrangement. 10 Thompson Street, Waikerie. Ph: 8541 3988 | Email: waikeriersl@bigpond.com

#### **WAIKERIE HERITAGE WALK**

Take in the history with this town walk, featuring the original Town Institute and Horse Trough.

Available from the Waikerie District Visitor Information Centre Strangman RD, Waikerie | Ph: 8541 0708

#### **WAIKERIE PIONEER MUSEUM**

The National Trust's Pioneer Museum nestled amongst a lovely grove of native pines in Doris Odgers Park. Located 5km from the town centre off Virgo Road it is surrounded by the very fruit



blocks that are the reason for Waikerie's existence. The Pioneer Museum houses clothing, household items, furniture, tools and machinery that reflect the everyday lifestyle of the early pioneers of the district. Browse through the museum exhibits then take a short stroll through the pines to the Hill Top Viewing Area. The Museum hosts regular open days and is open to individuals, tours and groups by arrangement (minimum donation applies).

297 Virgo Road, Waikerie. For bookings contact Mike & Joy Perry Ph: 8541 2260

#### **WAIKERIE TOY MUSEUM**

View toys dating back to the early 1900s. Dolls, tin, dinky, lesney, and collectable toys. Tricycles and scooters available for use by children as well as a sand pit and Tonka toys. Something of



interest for all ages. Gold coin donations appreciated.

Open by appointment only 89 Holder Top Road, Waikerie | Ph: 0429 990 336

#### **WAIKERIE MACHINERY MUSEUM**

appointment Open by this venue has on display stationery engines, vintage tractors, farm machinery and equipment used in a bygone era. Located on Rowe street next to the Waikerie Ferry



and pumping station. Ph Erica: 8541 3767 or 0448 757 456

about two million being sufficiently cured that they would return to duty. Horses were heavily used in World War I and were involved in the war's first military conflict involving Great Britain. A Memorial



to commemorate the work of the Australian War Horses is placed in the gardens at the top of Barwell Ave.

Barmera Visitor Information Centre, Barwell Avenue, Barmera. Ph: 8588 2289 | www.barmeratourism.com.au

#### **LAKE BONNEY**

Lake Bonney, a natural fresh water lake fed from the River Murray via Chambers Creek, was first



seen by Europeans in 1838 by Joseph Hawdon and his fellow drover, Charles Bonney, while herding some 300 cattle along the banks of the Murray from Howlong near Albury, to the recently established settlement of Adelaide. Following the discovery Lake Bonney became a sought after destination as the Overlanders, whilst using "Stoney Pinch Track", stopped to water stock en route between Ral Ral and Wentworth. The Lake has a surface area of 1,687 hectares, holds approximately 59,000 mega litres and is up to 8 metres at its deepest point.

Barmera Visitor Information Centre.

Ph: 8588 2289 | www.barmeratourism.com.au

#### **BARMERA TOWN CLOCK**

The Clock Tower is a memorial to Captain Charles Sturt who camped on the shores of Lake Bonney from 30th of August until the 3rd of September 1844, during his overland search for the



inland sea. The tower was built on the centenary of his visit.

#### LOVEDAY INTERNMENT CAMP

In 1939 when England declared war on Germany, Australia joined the other Commonwealth countries in sending armed forces to the aid of King and Country. When Italy joined the AXIS, German and Italian civilians throughout the UK were



arrested for security purposes, and with invasion of Great Britain imminent, they were shipped to Canada and Australia where they were incarcerated with their fellow country men. After Japan entered the war, Japanese civilians were detained across Australia and throughout the Pacific. Approximately 2,000 Japanese men were interned at Camp 14 at Loveday. They joined the Germans and Italians already behind wire in Camps 9 and 10. It was the largest group of internment camps in Australia, and was designed to hold 6,000 internees, while over 1500 army personnel were based there. Group Commandant Lt Col Dean introduced the payment of one shilling a day to any internees who were prepared to work, and supervised cultivation of 440 acres, which was planted up to vegetables for consumption and for seed which was distributed around the nation. Juice from the tomatoes was canned and sent to the allies in the Pacific, while the opium poppies supplied raw opium for morphine and pyrethrum daisies were used for insect repellent. Pigs were bred for market and the poultry farm supplied dressed hens and eggs for the army hospitals and army camps. Work gangs carried out maintenance on roads, repaired army tents, and made soap, while the wood camps provided

#### **BARMERA HERITAGE WALK**

This walk is approximately 4.5km long and includes a stroll through the foundations of Barmera discovering the struggles and triumphs of the towns early settlers.

Available at the Barmera Visitor Information Centre. Ph: 8588 2289 | www.barmeratourism.com.au

#### **COBDOGLA IRRIGATION AND STEAM MUSEUM**

A site littered with history and heritage, the museum features a Humphrey Pump. With the focus being on early irrigation history and steam powered engineering



principles. There is also a 1908 Bagnall Steam Train offering rides through the extensive landscaped grounds on open days. Incorporated are dioramas depicting the regions development from pre-white settlement through the early years. Tours and diesel train rides can be arranged.

www.cobdoglasteammuseum.com.au | Ph: 0403 036 949

#### **HISTORIC OVERLAND CORNER HOTEL**

Situated beside the Murray River this hotel has survived floods and ruin. This local icon was originally built in 1859 by the Brand Brothers. Book in for guided tours of the hotel at 11am daily



when open, \$10pp. Enjoy the free campsites and 24hr toilet facility around the Hotel. Incorporates a museum relating back to the days of the Overlanders. Learn the stories behind the ghosts of Overland Corner.

Open for lunch Tuesday - Sunday from 12noon, Dinner Friday - Saturday from 6pm-8pm. Other evenings by appointment. 205 Old Coach Road, Overland Corner. Ph: 8588 7021 | www.overlandcornerhotel.com.au

#### **HISTORY WALK OF BERRI "STEP BACK IN TIME IN BERRI"**

This walk features:

- A Special Place for Jimmy James
- Berri Bridge Mural
- Berri Ferry Landing
- Post World War II Veterans Memorial

 Captain Charles Sturt & River Boat Trail Available from the Berri Visitor Information Centre.

Riverview Drive, Berri. Ph: 8582 5511

#### **RENMARK PARINGA COMMUNITY MUSEUM**

Old time farm machinery, come and see the implements of yesteryear, bringing history back to life. The museum is available for use by the community for picnics and



BBQs. Spend a little time here, you will be glad that you did.

Open: Monday, Tuesday, Wednesday and Friday: 9am - 2pm Saturday: 9am-12noon.

Sturt Highway, Paringa | Ph: 0423 050 732.

#### **ARGO BARGE**

Renowned as the largest barge to operate on the Murray River system, the Argo was used mainly to pump water into or out of



#### **NAPPER'S BRIDGE & NAPPER'S RUINS**

Napper's Bridge, at the junction of Chambers Creek and Lake Bonney, was originally built incorporating a weir in 1914 by our early settlers during drought conditions. Napper's Ruins, a little further north, are of



the Lake Bonney Hotel originally built for workers of Cobdogla Station, and an accommodation house built in 1859 which housed Overlanders who traversed this great country in the early 1900s. Interpretive information is available at the ruins.

Barmera Visitor Information Centre, Barwell Avenue, Barmera. Ph: 8588 2289 | www.barmeratourism.com.au

#### **BARMERA WAR MEMORIAL**

Such was the use of horses on the Western Front that over 8 million died on all sides fighting in the war. Two and a half million horses were treated in veterinary hospitals with timber for the army. After the war Camp 14 was used as a transit station for POWs waiting to be shipped home. It closed in 1946.

More information on tours and displays can be located at the Barmera Visitor Information Centre. Ph: 8588 2289

#### **THE BLUEBIRD MONUMENT**

More recent history was made in 1964 when world renowned Donald Campbell and his dedicated team attempted to break the World Water Speed record,



reaching an Australian Water Speed Record of 216mph (475 km per hour). Campbell later succeeded with a World Water Speed record (276.33mph/607.93kph) in Western Australia and remains to this day the only person to achieve both Land and Water World Speed Record in the same calendar year. A monument to Donald Campbell and a representative model of the Bluebird K7 can be found on the foreshore of Lake Bonney. More information is available at the Barmera Visitor Information Centre, Barwell Ave, Barmera.

Ph: 8588 2289 | www.barmeratourism.com.au

the main river. In the 1920s, the Argo Barge was employed in the construction of the locks, weirs and barrages.

Open for inspection Monday to Friday 9am to 5pm and Weekends & Public Holidays 10am to 2pm. 84 Murray Avenue, Renmark | Ph: 8580 3060

#### **P.S. INDUSTRY**

Built at Goolwa S.A, the P.S. Industry was commissioned as a work boat for the S.A **Engineering & Water Supply** Department in January



1911. The P.S. Industry played a major role in keeping the river open to traffic, as it removed snags and later assisted to construct locks and weirs. Retiring in 1969 it became a floating static museum until the formation of a volunteer group in 1990. Due to the fantastic volunteers, it steams at regular times throughout the year and is moored on the Renmark riverfront.

For further information and cruising details please contact the Renmark Paringa Visitor Information Centre. 84 Murray Avenue, Renmark | Ph: 08 8580 3060 www.renmarkparinga.sa.gov.au/discover